

USGS Highlights March 2019



February 14, 2019 Event



- 26 direct measurements in the Truckee and Carson Basins
- Peak verifications, highest event so far in 2019 Water Year
- 1 pending indirect
- > Sediment sampling on Clear Creek
- Elko routine visits happening during event
- New ratings developed for Winters, Davis, and NTD Big Fish



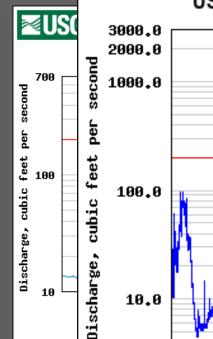


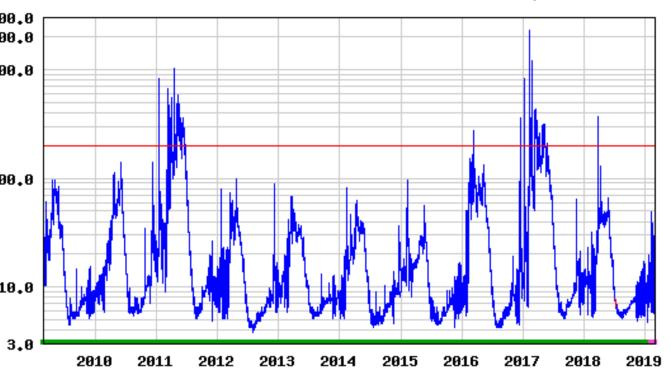


Feb 27-28 Martin Greek Event

≥USGS

USGS 10329500 MARTIN CK NR PARADISE VALLEY, NV



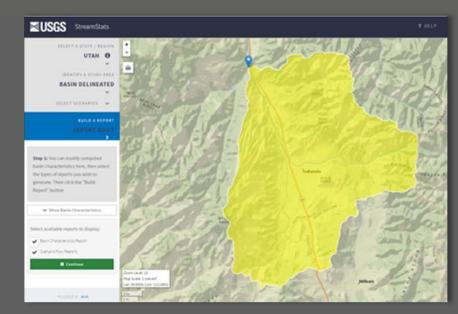


- Discharge
- Estimated discharge
- Period of approved data
- Period of provisional data
- Maximum wadable discharge



Nevada is Implementing StreamStats

- StreamStats is web-based application that allows the user to click on any stream point in the state. The drainage basin is automatically delineated
- Streamflow statistics (such as peak flows, mean flows, low flows), and basin characteristics (such as area, mean slope, mean elevation, % forest cover) are automatically calculated for the select point
- Easy to use, automated, no specialized training or software need

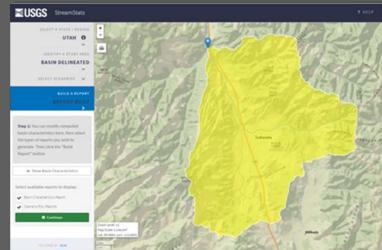


Fully implemented in 33 states with 4 states in process



Nevada is Implementing StreamStats

- Currently have funding from NV BLM to implement the application, include some basin characteristics and streamflow statistics
- We need partners to help to identify and fund the development of additional basin characteristics and streamflow statistics are also need
- ◆ An open house will be held later this spring (date to be determined) with numerous stakeholders to discuss current and potential application development





New and Discontinued Gages for 2019



- > 10348550 DAVIS CK AT DAVIS CK CMPGRD RD NR WASHOE CITY
- ➤ 10348570 WINTERS CK BLW US ALT 395 NR WASHOE CITY
- 362910114280401 Kaolin Spring near Moapa
- > 09415090 VIRGIN RV AT MESQUITE pending
- ➤ 09415250 VIRGIN RV ABV LAKE MEAD NR OVERTON move before May.













New Hydrographer Faces



Director Berger's retirement





Very Little Data Loss

⇒ National level equipment outage – 14% of gages across the country affected.

10348000 TRUCKEE RV AT REN

4 Gages in Vegas

Winter conditions









USGS is working to restore the approximately 14% of streamgages

that are offline due to an issue with the telemetry system that records and

transmits streamgage data. Learn more @

on.doi.gov/2O19bxa

O 37 2:34 PM - Oct 24, 2018



10348200 TRUCKEE RV NR SPARKS Vandalism

- ⇒ 4/2: Old gage house was pushed over
- ⇒ 4/19: Solar panel stolen from gage house.
- 6/26: Gage broken into, battery stolen, equipment damaged
- ⇒ 7/4: Solar panel stolen from gage house
- ⇒ 8/7: More damage
- ⇒ 8/8: Cage around gage installed by TMWA
- ⇒ 11/21: More damage







Gages Impacted by Fire in 2018

⇒ 10329500 MARTIN CK NR PARADISE VALLEY

⇒ 13174500 OWYHEE RV NR GOLD CK

⇒ 10316500 LAMOILLE CK NR LAMOILLE

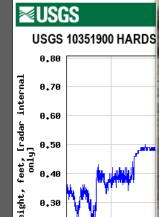






Hardscrabble

- Hazard
- ⇒ Last 6 r






Feb 25 2019 Feb 26 2019

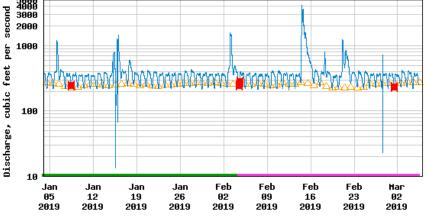
0.20



09419800 LV WASH BLW LAKE LAS VEGAS NR

BOULDER CITY





- △ Median daily statistic (31 years) Period of provisional data Discharge
- Measured discharge
- Period of approved data

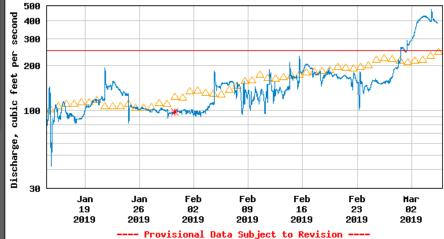


10323425 HUMBOLDT RV AT OLD US 40 BRG AT DUNPHY



™USGS

USGS 10323425 HUMBOLDT RV AT OLD US 40 BRG AT DUNPHY, NV

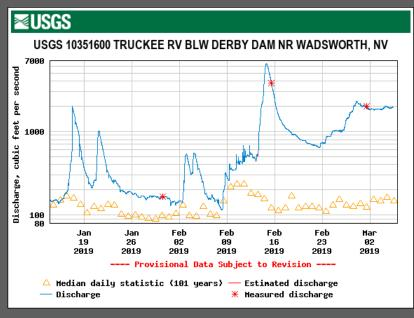


- △ Median daily statistic (27 years) ⊁ Measured discharge

 - Discharge Hadable below this discharge



10351600 TRUCKEE RV BLW DERBY DAM NR WADSWORTH

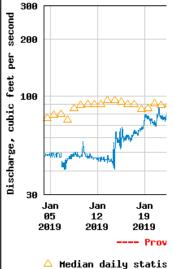




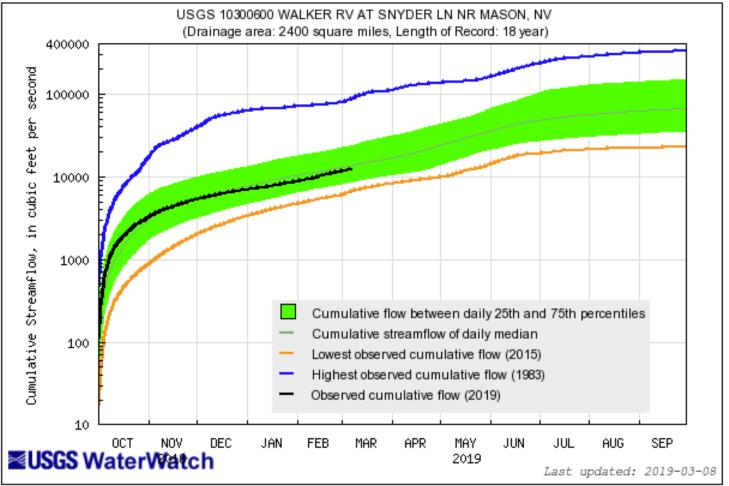


10300600 WALKER RV AT SNYDER LN MASON

≥USGS USGS 10300600 W/ 300 200 cubic feet 100



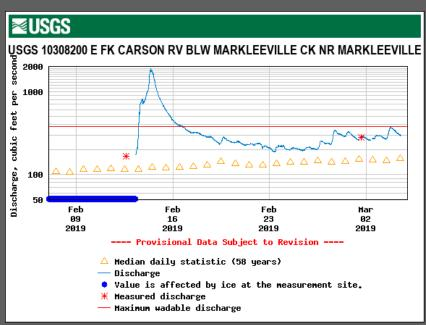
Discharge





10308200 E FK CARSON RV BLW MARKLEEVILLE CK NR MARKLEEVILLE

- 2 stage sensors
- 2 peak verifications
- ⇒ 5 minute data, 15 minute transmits








10311000 CARSON RV NR CARSON CITY

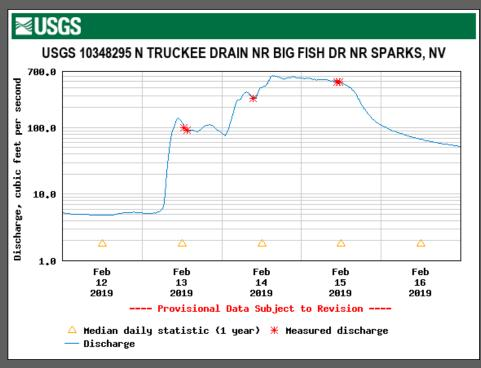






Cumulative Streamflow, in millions of cubic

10348295 N TRUCKEE DRAIN NR BIG FISH DR NR SPARKS

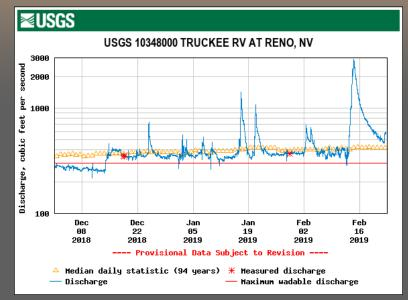






New Equipment Deployed

- 10350000 TRUCKEE RV AT VISTA
- 10348000 TRUCKEE RV AT RENO
- ⇒ 10351600 TRUCKEE RV BLW DERBY DAM NR WADSWORTH
- ⇒ 10347460 TRUCKEE RV NR MOGUL
- 10308200 E FK CARSON RV BLW MARKLEEVILLE CK
- 10348200 TRUCKEE RV NR SPARKS
- ⇒ 10296500 W WALKER RV NR COLEVILLE, CA
- 10349300 STEAMBOAT CK AT STEAMBOAT
- 10310000 W FK CARSON RV AT WOODFORDS, CA
- 2 down south

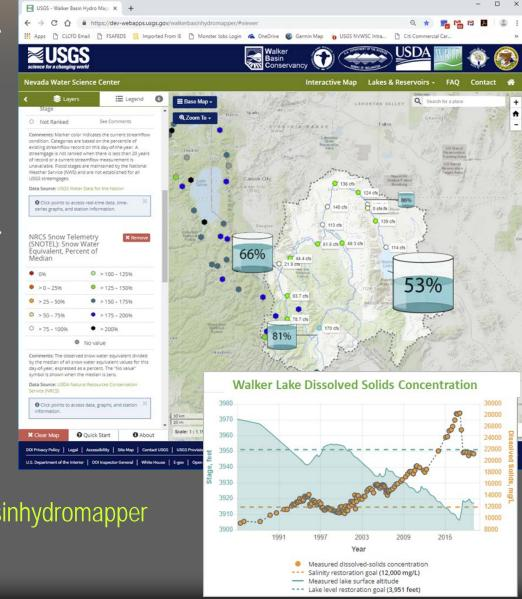






Walker Basin Hydro Mapper II

- Current streamflow and storage.
- New functionality:
 - NRCS SNOTEL data.
 - Interactive hydrographs.
 - Weather warnings and radar.
 - Mobile and tablet platform friendly.
 - Walker Lake TDS.
 - Plus much more.
- ⇒ Release date April 1.



Soft release is currently available:

https://dev-webapps.usgs.gov/walkerbasinhydromapper



What??? It's Already Irrigation Season?

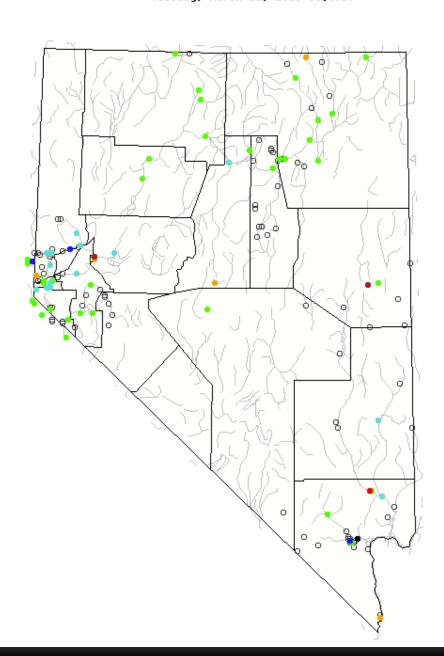
- ⇒ New run-off/snow?
- Base flows are relatively high
- ⇒ Irrigation releases: Lahontan, Truckee Canal Wadsworth, Lower Walker River
- Approval and publication of 2018 data
- ◆ Annual well run
- ⇒ No warm rain....PLEASE!!!!



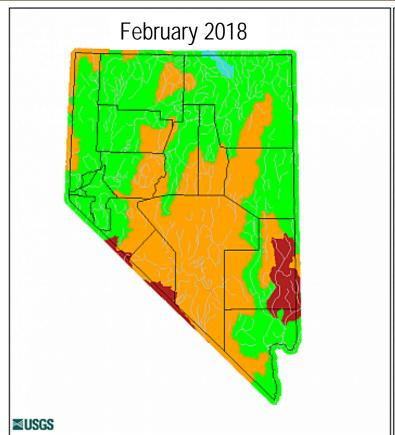
WaterWatch

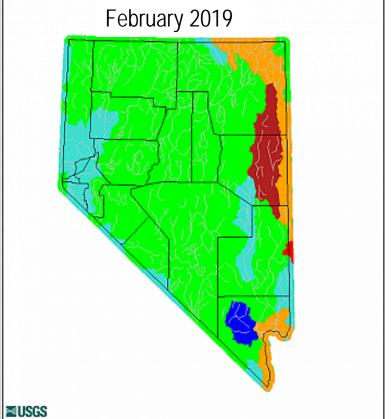
Explanation - Percentile classes										
•	•	•	•		•	•				
Low	<10	10-24	25-75	76-90	>90	Lillah	Not-ranked			
	Much below normal	Below normal	Normal	Above normal	Much above normal	High				

Tuesday, March 12, 2019 09:30ET









Explanation - Percentile classes											
Low	<10	10-24	25-75	76-90	>90	High	No Data				
	Much below normal	Below normal	Normal	Above normal	Much above normal						





cience for a changing world


WaterNow



Current conditions on-demand:

Send an email message to WaterNow@usgs.gov where either the Subject or the first line of the message contains the USGS Site Number of the gage you want to query (optionally add parameter codes to customize your query). You will receive a response within a few minutes

(http://water.usgs.gov/waternow/).



WaterAlert



Threshold-triggered notifications:

Sign up for daily or hourly email or text alerts about current water conditions using your thresholds for streamflow, groundwater, water quality, and precipitation at any of the 12,000+ sites where USGS collects real-time water data (http://water.usgs.gov/wateralert/).

USGS WaterAlert

Subscription Form

Site Info:

Site Number: 07288280

BIG SUNFLOWER RIVER NR Site Name: MERIGOLD, MS

Agency: USGS

Transaction ID:

about this... Send Notification To:

O My mobile phone O My email address

Notification Frequency: about this... Hourly 0

Daily 0

Streamflow Data-type about this... Parameter:

Discharge (cfs) Gage height (ft)

Threshold Condition: about this...

- Greater than (>)
- Real-time value is greater O Less than (<) than: [Outside a range (< or>)
- O Inside a range (> and <)

